ATTACHMENT A LEGAL DESCRIPTION OF PROPERTIES

EXHIBIT A

Property

	Assessor Parcel # 225-323-13
	Assessor Parcel # 225-033-37
	Assessor Parcel # 225-033-49
	Assessor Parcel # 225-033-50
	Assessor Parcel # 225-033-51
	Assessor Parcel # 225-361-10
	Assessor Parcel # 225-402-03
	Assessor Parcel # 225-033-36
	Assessor Parcel # 225-033-39
	Assessor Parcel # 225-033-20
	Assessor Parcel # 225-321-21
	Assessor Parcel # 225-101-03
	Assessor Parcel # 469-290-04
12	Assessor Parcel # 225-361-11
	Assessor Parcel # 225-343-03
	Assessor Parcel # 225-343-07
	Assessor Parcel # 225-343-08
	Assessor Parcel # 225-321-01
	Assessor Parcel # 225-401-06
	Assessor Parcel # 225-401-32
	Assessor Parcel # 247-031-16
	Assessor Parcel # 247-122-15

Legal Description Parcel No. 247006 APN 247-031-10 Barren Ridge Renewable Transmission Project Transmission Line Right of Way

Lot 40 of Block 5 of Aqueduct City Tract, in the County of Kern, State of California, as per map thereof recorded in Book 2, page 19 of Maps in the office of the County Recorder of said County.

Written by A38.
Checked by A38.
Date 9/10/09

Legal Description Parcel No. 247010 APN 247-032-21 Barren Ridge Renewable Transmission Project Transmission Line Right of Way

Lots 8, 9, and 10 of Block 12 of Aqueduct City Tract, in the County of Kern, State of California, as per map thereof recorded in Book 2, page 19 of Maps in the office of the County Recorder of said County.

Written by Checked by OF38... Date 9/18/09.....

Legal Description Parcel No. 247016 APN 247-033-32 Barren Ridge Renewable Transmission Project Transmission Line Right of Way

Lot 18 of Block 21 of Aqueduct City Tract, in the County of Kern, State of California, as per map thereof recorded in Book 2, page 19 of Maps in the office of the County Recorder of said County.

Written by Checked by Office.

Date 9/18/09

Legal Description Parcel No. 247018 APN 247-033-22 Barren Ridge Renewable Transmission Project Transmission Line Right of Way

Lots 25, 26, 27, and 28 of Block 21 of Aqueduct City Tract, in the County of Kern, State of California, as per map thereof recorded in Book 2, page 19 of Maps in the office of the County Recorder of said County.

Written by A35 Checked by A35 Date 9/18/09

Legal Description Parcel No. 247019 APN 247-033-28 Barren Ridge Renewable Transmission Project Transmission Line Right of Way

Lots 29, 30, and 31 of Block 21 of Aqueduct City Tract, in the County of Kern, State of California, as per map thereof recorded in Book 2, page 19 of Maps in the office of the County Recorder of said County.

Written by CR35.
Checked by CR35.
Date 9/18/09


Legal Description Parcel No. 247027 APN 247-061-07 Barren Ridge Renewable Transmission Project Transmission Line Right of Way

Lots 44, 45, 46, 47, and 48 of Block 27 of Aqueduct City Tract, in the County of Kern, State of California, as per map thereof recorded in Book 2, page 19 of Maps in the office of the County Recorder of said County.

Written by AVC Checked by CH3B. Date 2/18/07

Legal Description Parcel No. 247042 APN 247-121-09 Barren Ridge Renewable Transmission Project Transmission Line Right of Way

Lots 37, 38, 39, and 40 of Block 55 of Aqueduct City Tract, in the County of Kern, State of California, as per map thereof recorded in Book 2, page 19 of Maps in the office of the County Recorder of said County. Excepting therefrom those portions of said Lots described in Final Order of Condemnation Case No. 99-244, of the Superior Court of the State of California for the County of Kern, a certified copy thereof being recorded on September 15, 1969, in Book 4317, page 313 of Official Records in the office of the County Recorder of said County.




Legal Description Parcel No. 247047 APN 247-122-22 Barren Ridge Renewable Transmission Project Transmission Line Right of Way

Lots 33, 34, and 35 of Block 58 of Aqueduct City Tract, in the County of Kern, State of California, as per map thereof recorded in Book 2, page 19 of Maps in the office of the County Recorder of said County.

Written by AVC Checked by 5335 Date 5/18/07

Legal Description Parcel No. 247048 APN 247-122-28 Barren Ridge Renewable Transmission Project Transmission Line Right of Way

Lots 36, 37, and 38 of Block 58 of Aqueduct City Tract, in the County of Kern, State of California, as per map thereof recorded in Book 2, page 19 of Maps in the office of the County Recorder of said County.



Legal Description Parcel No. 247051 APN 247-125-01 Barren Ridge Renewable Transmission Project Transmission Line Right of Way

Lot 50 of Block 57 of Aqueduct City Tract, in the County of Kern, State of California, as per map thereof recorded in Book 2, page 19 of Maps in the office of the County Recorder of said County.

Written by Checked by

Legal Description Parcel No. 247063 APN 247-136-20 Barren Ridge Renewable Transmission Project Transmission Line Right of Way

Lots 39, 40, and 41 of Block 88 of Aqueduct City Tract, in the County of Kern, State of California, as per map thereof recorded in Book 2, page 19 of Maps in the office of the County Recorder of said County.

Written by 135.
Checked by 135.
Date 9/18/09

Legal Description Parcel No. 247065 APN 247-136-22 Barren Ridge Renewable Transmission Project Transmission Line Right of Way

Lots 45 and 46 of Block 88 of Aqueduct City Tract, in the County of Kern, State of California, as per map thereof recorded in Book 2, page 19 of Maps in the office of the County Recorder of said County.

Written by 1935 Checked by 935 Date 3/12/10


Legal Description Parcel No. 247068 APN 247-135-26 Barren Ridge Renewable Transmission Project Transmission Line Right of Way

Lot 16 of Block 89 of Aqueduct City Tract, in the County of Kern, State of California, as per map thereof recorded in Book 2, page 19 of Maps in the office of the County Recorder of said County.

Written by ACChecked by (#3.9) Date 2/18/09

Legal Description Parcel No. 247075 APN 247-206-14 Barren Ridge Renewable Transmission Project Transmission Line Right of Way

Lot 19 of Block 104 of Aqueduct City Tract, in the County of Kern, State of California, as per map thereof recorded in Book 2, page 19 of Maps in the office of the County Recorder of said County.



Legal Description Parcel No. 225037 APN 225-033-35 Barren Ridge Renewable Transmission Project Transmission Line Right of Way


That portion of Southeast Quarter of the Southwest Quarter of the Northeast Quarter of Section 19, T. 32 S., R. 36 E., M.D.M., in the County of Kern, State of California, according to the Official Plat thereof, described in Deed recorded on August 15, 2006 as Instrument No. 0206200452 of Official Records in the office of the County Recorder of said County, lying southeasterly of the southeasterly sideline of that certain strip of land, 250 feet wide, described in Deed recorded on August 27, 1968, in Book 4191, page 231 of Official Records in the office of the County Recorder of said County.



Written by ASS Checked by ANS Date 1-12-10

Legal Description Parcel No. 225029 APN 225-362-03 Barren Ridge Renewable Transmission Project Transmission Line Right of Way

Those portions of Southwest Quarter of the Southwest Quarter, and the West Half of the Southeast Quarter of the Southwest Quarter of Section 17, T. 32 S., R. 36 E., M.D.M., in the County of Kern, State of California, according to the Official Plat thereof, described in Deed recorded on January 19, 1990, in Book 6337, page 1070 of Official Records in the office of the County Recorder of said County, lying within a strip of land, 200 feet wide, the northwesterly sideline thereof being coincident with the southeasterly sideline, and the northeasterly prolongation of said southeasterly line, of that certain 250 foot wide strip of land described in Final Order of Condemnation Case No. 98659, of the Superior Court of the State of California for the County of Kern, a certified copy thereof being recorded on April 16, 1971 as Instrument No. 26346 in Book 4514, page 759 of Official Records in the office of the County Recorder of said County.





Legal Description Parcel No. 225030 APN 225-284-02 Barren Ridge Renewable Transmission Project Transmission Line Right of Way

That portion of North Half of the Northwest Quarter of the Northwest Quarter of Section 20, T. 32 S., R. 36 E., M.D.M., in the County of Kern, State of California, according to the Official Plat thereof, described in Deed recorded on July 17, 2006 as Instrument No. 0206172312 of Official Records in the office of the County Recorder of said County, lying within a strip of land, 200 feet wide, the northwesterly sideline thereof being coincident with the southeasterly sideline, and the southwesterly and northeasterly prolongations of said southeasterly sideline, of that certain 250 foot wide strip of land described in Deed recorded on November 5, 1970 in Book 4454, page 929 of Official Records in the office of the County Recorder of said County.

Written by PSS Checked by RW Date 1-12-10



Legal Description Parcel No. 225003 APN 225-321-03 Barren Ridge Renewable Transmission Project Transmission Line Right of Way

That portion of the South Half of the Northwest Quarter of Section 3, T. 32 S., R. 36 E., M.D.M., in the County of Kern, State of California, according to the Official Plat thereof, described in deed recorded on July 28, 1987 in Book 6031, page 827 of Official Records in the office of the County Recorder of said County, lying within a strip of land, 200 feet wide, the northwesterly sideline thereof being coincident with the southeasterly sideline, and the northeasterly prolongation of said southeasterly sideline, of that certain 250 foot wide strip of land described in deed recorded on January 15, 1970, in Book 4355, page 125 of Official Records in the office of the County Recorder of said County.

Written by ASB Checked by RW Date 12-17-09



Legal Description Parcel No. 225022 APN 225-401-18 Barren Ridge Renewable Transmission Project Transmission Line Right of Way


That portion of the West Half of the Northwest Quarter of the Southwest Quarter of the Southwest Quarter of Section 9, T. 32 S., R. 36 E., M.D.M., in the County of Kern, State of California, according to the Official Plat thereof, described in deed recorded on June 11, 2002 as Instrument No. 0202093171 of Official Records in the office of the County Recorder of said County, lying southeasterly of the southeasterly line of that certain 250 foot wide strip of land described in Final Order of Condemnation Case No. 98659 of the Superior Court of the State of California for the County of Kern, a certified copy thereof being recorded on May 22, 1970 in Book 4400, page 397 of Official Records in the office of the County Recorder of said County. Excepting therefrom the South Half of the South Half of said West Half of the Northwest Quarter of the Southwest Quarter of Section 9.



Written by \$35.
Checked by RW
Date 921-09

Legal Description Parcel No. 461004 APN 461-150-10 Barren Ridge Renewable Transmission Project Transmission Line Right of Way

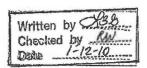
That portion of Section 25, T. 31 S., R. 36 E., M.D.M., in the County of Kern, State of California, according to the Official Plat thereof, described in Deed recorded on August 18, 1999 as Instrument 0199119075 of Official Records in the office of the County Recorder of said County, lying within a strip of land, 200 feet wide, the northwesterly sideline thereof being coincident with the southeasterly sideline, and the southwesterly and northeasterly prolongations of said southeasterly line, of that certain 250 foot wide strip of land described in Deed recorded on November 8, 1977, in Book 5067, page 1906 of Official Records in the office of the County Recorder of said County. The southeasterly sideline of said strip of land, 200 feet wide, shall extend southwesterly and northeasterly so as to terminate on the westerly and northerly lines of said Section 25.





Legal Description Parcel No. 225028 APN 225-362-05 Barren Ridge Renewable Transmission Project Transmission Line Right of Way

That portion of Northeast Quarter of the Southwest Quarter of Section 17, T. 32 S., R. 36 E., M.D.M., in the County of Kern, State of California, according to the Official Plat thereof, described in Deed recorded on March 25, 2005 as Instrument No. 0205072877 of Official Records in the office of the County Recorder of said County, lying within a strip of land, 200 feet wide, the northwesterly sideline thereof being coincident with the southeasterly sideline, and the southwesterly and northeasterly prolongations of said southeasterly sideline, of that certain strip of land, 250 feet wide, described in Deed recorded on August 5, 1969 in Book 4304, page 507 of Official Records in the office of the County Recorder of said County.





Legal Description Parcel No. 225005 APN 225-321-22 Barren Ridge Renewable Transmission Project Transmission Line Right of Way

That portion of the South Half of the North Half of the West Half of the Southwest Quarter of Section 3, T. 32 S., R. 36 E., M.D.M, in the County of Kern, State of California, according to the Official Plat thereof, described in deed recorded on December 11, 1981 in Book 5423, page 2188 of Official Records in the office of the County Recorder of said County, lying within a strip of land, 200 feet wide, the northwesterly sideline thereof being coincident with the southeasterly sideline, and the southwesterly prolongation of said southeasterly sideline, of that certain 250 foot wide strip of land described in Deed recorded on May 2, 1972, in Book 4670, page 982 of Official Records in the office of the County Recorder of said County.

Written by 13.5 Checked by 10W Date 12-17-09



Legal Description Parcel No. 225001 APN 225-323-13 Barren Ridge Renewable Transmission Project Transmission Line Right of Way

That portion of the North Half of the Northeast Quarter of Section 3, T. 32 S., R. 36 E., M.D.M., in the County of Kern, State of California, according to the Official Plat thereof, described in Deed recorded on December 21, 2004 as Instrument No. 00204315438 of Official Records, in the office of the County Recorder of said County, lying northwesterly of a line parallel with and distant 200 feet southeasterly from the southeasterly sideline of that certain 250 foot wide strip of land described in Final Order of Condemnation Case No. 98659, of the Superior Court of the State of California for the County of Kern, a certified copy thereof being recorded on September 7, 1971, in Book 4571, page 241 of Official Records in the office of the County Recorder of said County.


Written by 130 Checked by 100 Date 9-16-09



Legal Description Parcel No. 225034 APN 225-033-37 Barren Ridge Renewable Transmission Project Transmission Line Right of Way


That portion of West Half of the Easterly 652 feet of the Southeast Quarter of the Northeast Quarter of Section 19, T. 32 S., R. 36 E., M.D.M., in the County of Kern, State of California, according to the Official Plat thereof, described in Deed recorded on September 7, 2005 as Instrument No. 0205244695 of Official Records in the office of the County Recorder of said County, lying within a strip of land, 200 feet wide, the northwesterly sideline thereof being coincident with the southeasterly sideline of that certain strip of land, 250 feet wide, described in Deed recorded on August 27, 1968, in Book 4191, page 231 of Official Records in the office of the County Recorder of said County.





Legal Description Parcel No. 225031 APN 225-033-49 Barren Ridge Renewable Transmission Project Transmission Line Right of Way


That portion of Northeast Quarter of the Northeast Quarter of the Northeast Quarter of Section 19, T. 32 S., R. 36 E., M.D.M., in the County of Kern, State of California, according to the Official Plat thereof, described in Deed recorded on December 21, 1999 as Instrument No. 0199180227 of Official Records in the office of the County Recorder of said County, lying southeasterly of the southeasterly sideline of that certain strip of land, 250 feet wide, described in Deed recorded on August 27, 1968, in Book 4191, page 231 of Official Records in the office of the County Recorder of said County.





Legal Description Parcel No. 225032 APN 225-033-50 Barren Ridge Renewable Transmission Project Transmission Line Right of Way


That portion of Southeast Quarter of the Northeast Quarter of the Northeast Quarter of Section 19, T. 32 S., R. 36 E., M.D.M., in the County of Kern, State of California, according to the Official Plat thereof, described in Deed recorded on December 21, 1999 as Instrument No. 0199180228 of Official Records in the office of the County Recorder of said County, lying within a strip of land, 200 feet wide, the northwesterly sideline thereof being coincident with the southeasterly sideline of that certain strip of land, 250 feet wide, described in Deed recorded on August 27, 1968, in Book 4191, page 231 of Official Records in the office of the County Recorder of said County.



Legal Description Parcel No. 225033 APN 225-033-51 Barren Ridge Renewable Transmission Project Transmission Line Right of Way

That portion of Southwest Quarter of the Northeast Quarter of the Northeast Quarter of Section 19, T. 32 S., R. 36 E., M.D.M., in the County of Kern, State of California, according to the Official Plat thereof, described in Deed recorded on December 21, 1999 as Instrument No. 0199180226 of Official Records in the office of the County Recorder of said County, lying southeasterly of the southeasterly sideline of that certain strip of land, 250 feet wide, described in Deed recorded on August 27, 1968, in Book 4191, page 231 of Official Records in the office of the County Recorder of said County.





Legal Description Parcel No. 225026 APN 225-361-10 Barren Ridge Renewable Transmission Project Transmission Line Right of Way

That portion of the Southwest Quarter of the Northeast Quarter of Section 17, T. 32 S., R. 36 E., M.D.M., in the County of Kern, State of California, according to the Official Plat thereof, described in Deed recorded on April 28, 2000 as Instument No. 0200051221 of Official Records in the office of the County Recorder of said County, lying within a strip of land, 200 feet wide, the northwesterly sideline thereof being coincident with the southeasterly sideline, and the southwesterly prolongation of said southeasterly line, of that certain strip of land, 250 feet wide, described in Final Order of Condemnation Case No. 98659, of the Superior Court of the State of California for the County of Kern, a certified copy thereof being recorded on October 8, 1971 as Instrument No. 28206 in Book 4584, page 838 of Official Records in the office of the County Recorder of said County.

Written by AB Checked by KW Date 1-12-10



Legal Description Parcel No. 225014 APN 225-402-03 Barren Ridge Renewable Transmission Project Transmission Line Right of Way

That portion of the East Half of the West Half of the Northwest Quarter of the Northeast Quarter of the Southwest Quarter of Section 9, T. 32 S., R. 36 E., MDM, in the County of Kern, State of California, according to the Official Plat thereof, described in deed recorded on December 30, 1991, in Book 6613, page 2080 of Official Records, in the office of the County Recorder of said County, lying within a strip of land 200 feet wide, the northwesterly sideline thereof being coincident with the southeasterly sideline, and the northeasterly prolongation of said southeasterly sideline, of that certain 250 foot wide strip of land described in Final Order of Condemnation Case No. 98659, of the Superior Court of the State of California for the County of Kern, a certified copy thereof being recorded on October 8, 1971 in Book 4584, page 829 of Official Records in the office of the County Recorder of said County.

Written by 39 Checked by 6W Date 12-17-69



Legal Description Parcel No. 225035 APN 225-033-36 Barren Ridge Renewable Transmission Project Transmission Line Right of Way

That portion of the Southeast Quarter of the Northeast Quarter of Section 19, T. 32 S., R. 36 E., M.D.M., in the County of Kern, State of California, according to the Official Plat thereof, described in Parcel 2 of Grant Deed recorded on April 28, 2009 as Instrument No. 0209059498 of Official Records in the office of the County Recorder of said County, lying within a strip of land, 200.00 feet wide, the northwesterly sideline thereof being coincident with the southeasterly sideline of that certain strip of land, 250 feet wide, described in Deed recorded on August 27, 1968, in Book 4191, page 231 of Official Records in the office of the County Recorder of said County.

No. C 31692

This property description has been prepared by me, or under my direction, in conformance with the Professional Land Surveyors Act.

Signature

Date:

ous O Some


2/15/13

Written by 13.6 Checked by 12.13 Date 2-13-13

Legal Description Parcel No. 225036 APN 225-033-39 Barren Ridge Renewable Transmission Project Transmission Line Right of Way

That portion of the South 545 feet of the Southeast Quarter of the Northeast Quarter of Section 19, T. 32 S., R. 36 E., M.D.M., in the County of Kern, State of California, according to the Official Plat thereof, described in Deed recorded on October 3, 2005 as Instrument No. 0205272035 of Official Records in the office of the County Recorder of said County, lying within a strip of land, 200 feet wide, the northwesterly sideline thereof being coincident with the southeasterly sideline of that certain strip of land, 250 feet wide, described in Deed recorded on August 27, 1968, in Book 4191, page 231 of Official Records in the office of the County Recorder of said County.





Legal Description Parcel No. 225040 APN 225-033-20 Barren Ridge Renewable Transmission Project Transmission Line Right of Way

That portion of East Half of the East Half of the West Half of Section 19, T. 32 S., R. 36 E., M.D.M., in the County of Kern, State of California, according to the Official Plat thereof, described in Deed recorded on May 15, 1980 in Book 5285, page 1903 of Official Records in the office of the County Recorder of said County, lying within a strip of land, 200 feet wide, the northwesterly sideline thereof being coincident with the southeasterly sideline, and the southwesterly prolongation of said southeasterly sideline, of that certain 250 foot wide strip of land described in Deed recorded on December 22, 1969 in Book 4348, page 634 of Official Records in the office of the County Recorder of said County.

Written by 935 Checked by 140 Date 1-12-10



Legal Description Parcel No. 225004 APN 225-321-21 Barren Ridge Renewable Transmission Project Transmission Line Right of Way

That portion of the North Half of the Northwest Quarter of the Southwest Quarter of Section 3, T. 32 S., R. 36 E., M.D.M., in the County of Kern, State of California, according to the Official Plat thereof, described in deed recorded on July 10, 2007 as Instrument No. 0207143962 of Official Records in the office of the County Recorder of said County, lying within a strip of land, 200 feet wide, the northwesterly sideline thereof being coincident with the southeasterly sideline, and the northeasterly prolongation of said southeasterly sideline, of that certain 250 foot wide strip of land described in Deed recorded on May 2, 1972, in Book 4670, page 982 of Official Records in the office of the County Recorder of said County.

Written by 83.6 Checked by MW Date 12-17-09



Legal Description Parcel No. 225042 APN 225-101-03 Barren Ridge Renewable Transmission Project Transmission Line Right of Way

That portion of Lot 1 of the Northwest Quarter of Section 30, T. 32 S., R. 36 E., M.D.M., in the County of Kern, State of California, according to the Official Plat thereof, described in Deed recorded on December 4, 2007 as Instrument No. 0207238891 of Official Records in the office of the County Recorder of said County, lying northwesterly of a line parallel with and distant 200 feet southeasterly of the southeasterly sideline of that certain strip of land, 250 feet wide, described in Deed recorded on October 1, 1969, in Book 4322, page 749 of Official Records in the office of the County Recorder of said County.



Written by A36
Checked by RW
Date 12-22-69

Legal Description Parcel No. 469002 APN 469-290-04 Barren Ridge Renewable Transmission Project Transmission Line Right of Way

That portion of the West Half of the South Half of the North Half of Lot 2 of the Southwest Quarter of Fractional Section 18, T. 31 S., R. 37 E., M.D.M., in the County of Kern, State of California, according to the Official Plat thereof, described in Deed recorded on July 26, 2004 as Instrument No. 0204173511 of Official Records in the office of the County Recorder of said County, lying within a strip of land 200 feet wide, the northwesterly sideline thereof being coincident with the southeasterly sideline, and the southwesterly prolongation of said southeasterly line, of that certain 250 foot wide strip of land described in Parcel 225 of Final Order of Condemnation Case No. 100-482, of the Superior Court of the State of California for the County of Kern, a certified copy being recorded on April 16, 1971 in Book 4514, page 662 of Official Records in the office of the County Recorder of said County.

Written by CP38 Checked by JRW Date JL-17-09



Legal Description Parcel No. 225027 APN 225-361-11 Barren Ridge Renewable Transmission Project Transmission Line Right of Way


That portion of the Southeast Quarter of the Northwest Quarter of Section 17, T. 32 S., R. 36 E., M.D.M., in the County of Kern, State of California, according to the Official Plat thereof, described in Deed recorded on December 16, 1987 in Book 6076, page 348 of Official Records in the office of the County Recorder of said County, lying southeasterly of the northwesterly sideline of that certain strip of land, 250 feet wide, described in Parcel No. 116-C of Easement Deed recorded on September 27, 1950 in Book 1732, page 93 of Official Records in the office of the County Recorder of said County.

Written by 38 Checked by 640.... Date 1-12-10....



Legal Description Parcel No. 225007 APN 225-343-03 Barren Ridge Renewable Transmission Project Transmission Line Right of Way

That portion of the Northwest Quarter of the Northwest Quarter of the Northeast Quarter of Section 9, T. 32 S., R. 36 E., M.D.M., in the County of Kern, State of California, according to the Official Plat thereof, described in deed recorded on December 16, 1987 in Book 6076, page 344 of Official Records in the office of the County Recorder of said County, lying southeasterly of the southeasterly sideline of that certain 250 foot wide strip of land described in Final Order of Condemnation Case No. 98659, of the Superior Court of the State of California for the County of Kern, a certified copy thereof being recorded on October 8, 1971 in Book 4584, page 833 of Official Records in the office of the County Recorder of said County.





Legal Description Parcel No. 225008 APN 225-343-07 Barren Ridge Renewable Transmission Project Transmission Line Right of Way


That portion of the Southeast Quarter of the Northwest Quarter of the Northeast Quarter of Section 9, T. 32 S., R. 36 E., M.D.M., in the County of Kern, State of California, according to the Official Plat thereof, described in deed recorded on December 16, 1987 in Book 6076, page 345 of Official Records in the office of the County Recorder of said County, lying within a strip of land, 200 feet wide, the northwesterly sideline thereof being coincident with the southeasterly sideline of that certain 250 foot wide strip of land described in Final Order of Condemnation Case No. 98659, of the Superior Court of the State of California for the County of Kern, a certified copy thereof being recorded on October 8, 1971 in Book 4584, page 833 of Official Records in the office of the County Recorder of said County.



Written by 36 Checked by kw Date 9-16-09

Legal Description Parcel No. 225009 APN 225-343-08 Barren Ridge Renewable Transmission Project Transmission Line Right of Way


That portion of the Southwest Quarter of the Northwest Quarter of the Northeast Quarter of Section 9, T. 32 S., R. 36 E., M.D.M., in the County of Kern, State of California, according to the Official Plat thereof, described in deed recorded on December 16, 1987 in Book 6076, page 346 of Official Records in the office of the County Recorder of said County, lying within a strip of land, 200 feet wide, the northwesterly sideline thereof being coincident with the southeasterly sideline, and the southwesterly prolongation of said southeasterly sideline, of that certain 250 foot wide strip of land described in Final Order of Condemnation Case No. 98659, of the Superior Court of the State of California for the County of Kern, a certified copy thereof being recorded on October 8, 1971 in Book 4584, page 833 of Official Records in the office of the County Recorder of said County.





Legal Description Parcel No. 225002 APN 225-321-01 Barren Ridge Renewable Transmission Project Transmission Line Right of Way

That portion of the North Half of the Northwest Quarter of Section 3, T. 32 S., R. 36 E., M.D.M., in the County of Kern, State of California, according to the Official Plat thereof, described in deed recorded on July 13, 1987 in Book 6025, page 2192 of Official Records in the office of the County Recorder of said County, lying within a strip of land, 200 feet wide, the northwesterly sideline thereof being coincident with the southeasterly sideline of that certain 250 foot wide strip of land described in Final Order of Condemnation Case No. 98659, of the Superior Court of the State of California for the County of Kern, a certified copy thereof being recorded on September 7, 1971, in Book 4571, page 241 of Official Records in the office of the County Recorder of said County.






Legal Description Parcel No. 225017 APN 225-401-06 Barren Ridge Renewable Transmission Project Transmission Line Right of Way

That portion of the Northwest Quarter of the Southeast Quarter of the Northwest Quarter of the Southwest Quarter of Section 9, T. 32 S., R. 36 E., M.D.M., in the County of Kern, State of California, according to the Official Plat thereof, described in deed recorded on April 14, 2004 as Instrument No. 00204083310 of Official Records in the office of the County Recorder of said County, lying southeasterly of the southeasterly line of that certain 250 foot wide strip of land described in Final Order of Condemnation Case No. 98659 of the Superior Court of the State of California for the County of Kern, a certified copy thereof being recorded on May 22, 1970 in Book 4400, page 397 of Official Records in the office of the County Recorder of said County.





Legal Description Parcel No. 225023 APN 225-401-32 Barren Ridge Renewable Transmission Project Transmission Line Right of Way

That portion of the South Half of the Southwest Quarter of the Northwest Quarter of the Southwest Quarter of the Southwest Quarter of the Southwest Quarter of Section 9, T. 32 S., R. 36 E., M.D.M., in the County of Kern, State of California, according to the Official Plat thereof, described in Deed recorded on November 5, 1971 in Book 4595, page 914 of Official Records in the office of the County Recorder of said County, lying within a strip of land, 200 feet wide, the northwesterly sideline thereof being coincident with the southeasterly line, and the southwesterly prolongation of said southeasterly sideline, of that certain 250 foot wide strip of land described in Final Order of Condemnation Case No. 98659 of the Superior Court of the State of California for the County of Kern, a certified copy thereof being recorded on May 22, 1970 in Book 4400, page 397 of Official Records in the office of the County Recorder of said County.

Written by #35 Checked by #W.... Date __12-17-19....



Legal Description Parcel No. 247002 APN 247-031-16 Barren Ridge Renewable Transmission Project Transmission Line Right of Way

Lots 4, 5, and 6 of Block 5 of Aqueduct City Tract, in the County of Kern, State of California, as per map thereof recorded in Book 2, page 19 of Maps in the office of the County Recorder of said County.

Written by AM Checked by CR36 Date 9/18/09

Legal Description Parcel No. 247049 APN 247-122-15 Barren Ridge Renewable Transmission Project Transmission Line Right of Way

Lots 39, 40, 41, and 42 of Block 58 of Aqueduct City Tract, in the County of Kern, State of California, as per map thereof recorded in Book 2, page 19 of Maps in the office of the County Recorder of said County.