PUBLIC WORKS & GANG REDUCTION COMMITTEE 10.24.2016

ENVISION

GARY LEE MOORE, P.E., ENV SP, CITY ENGINEER
MICHAEL SARULLO, P.E., ENV SP, PRINCIPAL CIVIL ENGINEER



Bureau of Engineering

What is Envision?







ZOFNASS PROGRAM

FOR SUSTAINABLE INFRASTRUCTURE

Graduate School of Design Harvard University

Envision was founded based on framework developed by:

American Public Works Association, American Society of Civil Engineers and

American Council Of Engineering Companies








AMERICAN COUNCIL OF ENGINEERING COMPANIES

100 Years of Excellence









United States Drought Monitor

CALIFORNIA

10.4.2016

Intensity:

DO Abnom ally Dry

D1 Moderate Drought

D2 Severe Drought

The Drought Monitor focuses on broad-scale conditions.

Local conditions may vary. See accompanying text summary for forecast statements.

Author:

Brian Fuchs National Drought Mitigation Center





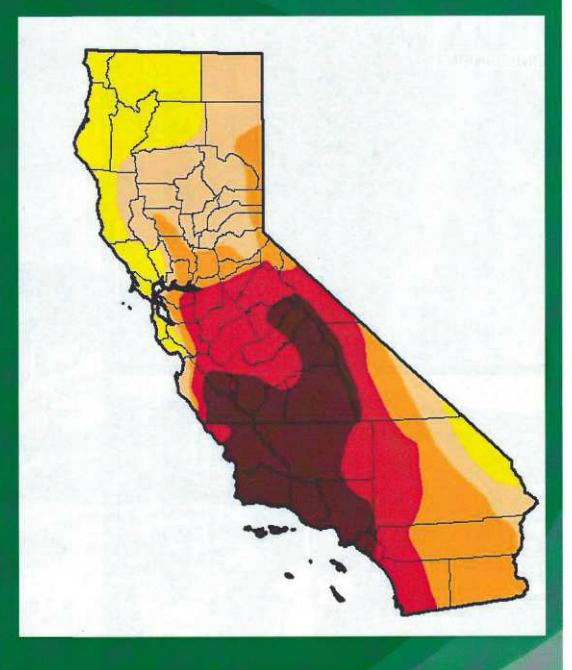




D3 Extreme Drought

D4 Exceptional Drought

http://droughtmonitor.unl.edu/

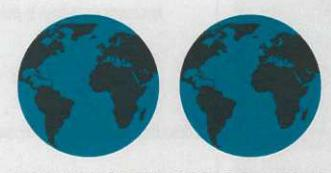




Population is growing, resources are being depleted....



The projected growth in world population and consumption is not sustainable...



BY 2030 WE WILL REQUIRE

2 PLANET EARTHS

TO MEET HUMANITY'S DEMAND FOR RENEWABLE RESOURCES

BUT WE HAVE ONLY ONE EARTH



#WhyFPMatters



How is Envision Organized?

60 CREDITS IN 5 CATEGORIES



Purpose, Community, Wellbeing



Collaboration, Management, Planning



Materials, Energy, Water



Siting, Land & Water, Biodiversity




Emissions, Resilience

ENVISION AWARD LEVELS

Recognition Level	Total Applicable Points (%)
Bronze Award	20
Silver Award	30
Gold Award	40
Platinum Award	50



Types of Infrastructure Projects



ENERGY

Geothermal

Hydroelectric

Nuclear

Coal

Natural Gas

Oil/Refinery

Wind

Solar

Biomass



WATER

Potable water distribution Capture/Storage

Water Reuse

Stormwater

Management

Flood Control



WASTE

Solid waste

Recycling

Hazardous

Waste Collection &

Transfer



TRANSPORT

Airports

Roads

Highways

Bikes

Pedestrians

Railways

Public Transit

Ports

Waterways




LANDSCAPE

Public Realm

Parks

Ecosystem

Services



INFORMATION

Telecommunications

Internet

Phones

Satellites


Data Centers


Sensors



Why Envision for Bureau of Engineering?

- Envision applies to infrastructure bulk of BOE's work.
- Addresses design, planning, construction, operations and maintenance
- Speaks to the triple bottom line: social, economic and environmental goals
- Supports the Mayor's sustainability pLAn
- · "Are we doing the "right" project?"








Projects Being Considered for Envision







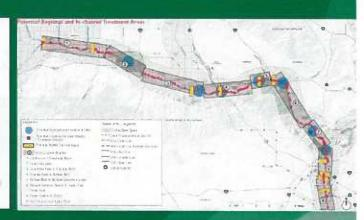
Sixth St Viaduct Replacement

Aliso Limekiln Creek Restoration

Taylor Yard Bike and Pedestrian Bridge







Albion Riverside Park

Wastewater Biotrickling Odor Control

LA River Projects





Partnership with LA County







Thank You!



